

2019 South County Site-Specific Plan Amendment (SSPA) Process & Plan Amendment Work Program Updates

Item Type: Information

Meghan Van Dam

Chief, Policy and Plan Development Branch, Planning Division Department of Planning and Zoning

DPC June 18, 2019



The South County Site-Specific Plan Amendment (SSPA) process will begin in September!

SSPA Preparation Items:

- Endorsement of timeline and parameters of SSPA process, including change to eligibility criteria
- Update to the Plan
 Amendment Work Program

Background

Countywide/Policy Plan
Amendments

Areawide Planning Studies

Comprehensive Plan Amendment Work Program

Site-Specific Plan Amendments (North/South County Cycle)

Additional Board-authorized Amendments

Site-Specific Plan Amendment (SSPA) Process

Adopted in June 2017

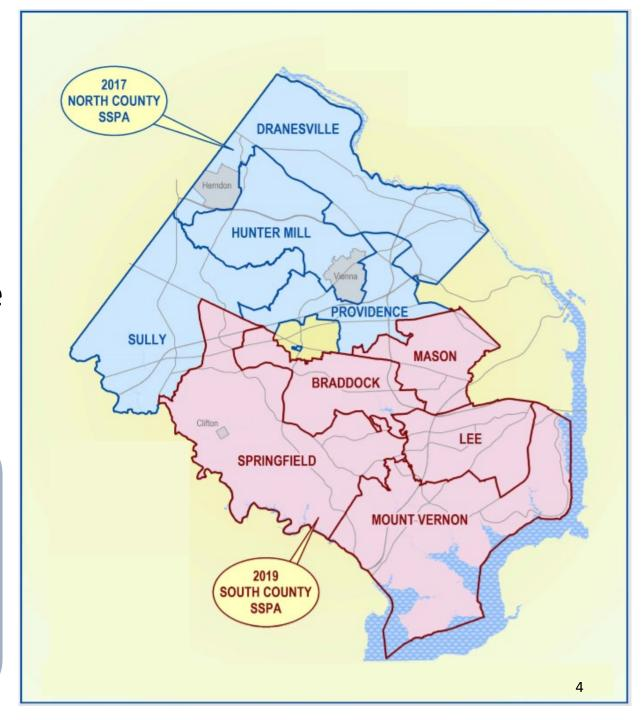
Four Year Cycle – North & South

Allows anyone to nominate a land use change to the Comprehensive Plan

Variety of Justification Reasons

4 North County SSPA Nominations remain underway

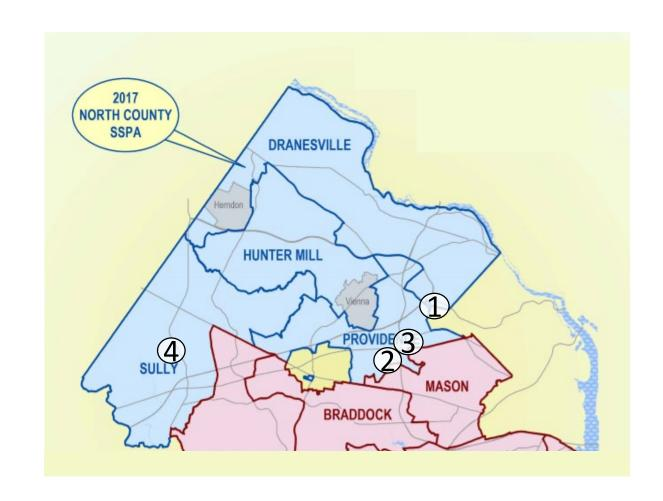
Preparation for South County SSPA



North County SSPA Current Activities

4 nominations added to work program as 3 Plan Amendments in July 2018

- 1. West Falls Church Transit Station Area (2018-I-1M)
- 2. Inova Center for Personalized Health (2018-I-1MS)
- 3. Fairview Park (2018-I-1MS)
- 4. Sully Station Shopping Center (2018-III-1BR)





South County SSPA Preparation

- Timeline
- Eligibility Criteria
- Plan Amendment Work Program Updates

South County SSPA Timeline

Staff recommends replicating North County SSPA timeline.

July – Dec 2019: Education & Nomination Period

January –July 2020: Screening Period Begin. August 2020: Impact Analysis & Detailed Review



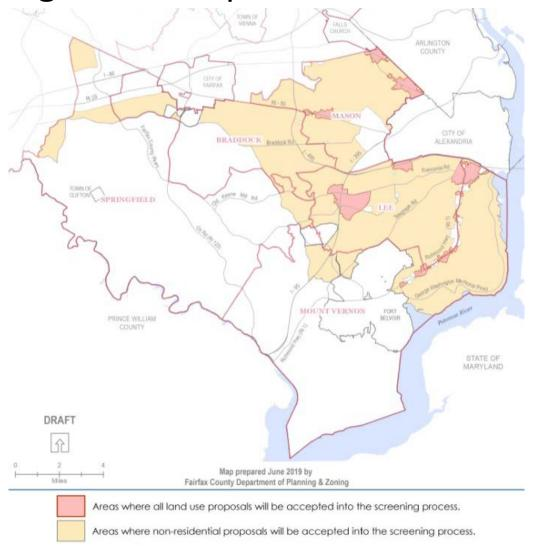
South County SSPA Eligibility Criteria

Staff recommends retaining 4 out of 5 Criteria from North County SSPA:

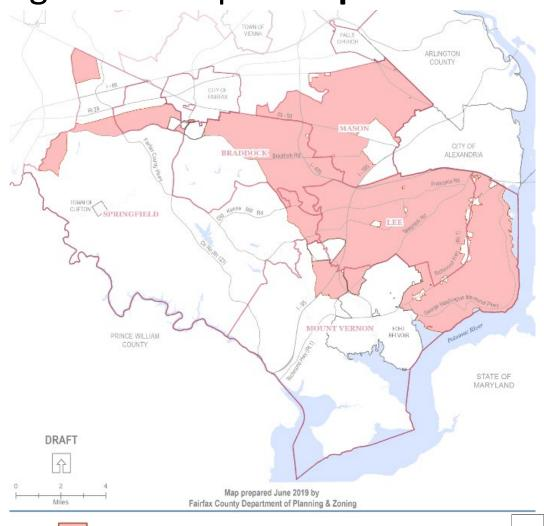
- 1. Land areas <u>not</u> subject of any pending Plan amendment or special studies;
- 2. Any land area <u>not</u> included in any Plan amendment that was adopted by the Board of Supervisors after September 3, 2015;
- 3. No Changes to the Policy Plan volume of the Comprehensive Plan;
- 4. No Amendments affecting countywide systems, such as the countywide transportation network, the countywide trails system, the Bicycle Master Plan, parks and public facilities; and,
- **5.** (Proposed to eliminate) No residential nominations within Proffer Legislation Exempt Mixed-Use Small Areas.

Proposed Revisions to SSPA Eligibility Criteria

Eligible Areas per **Current** Criteria



Eligible Areas per Proposed Criteria

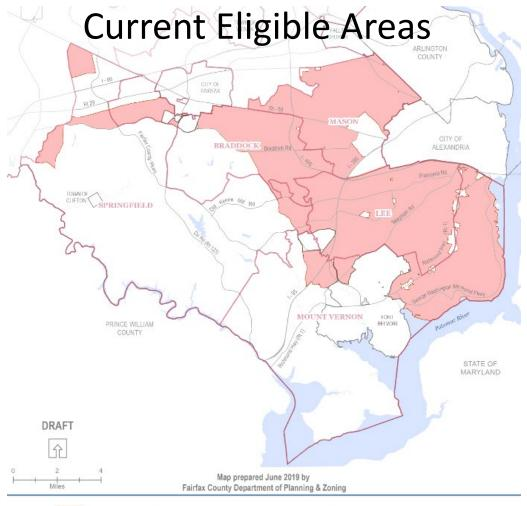


Plan Amendment Work Program Updates

Staff also recommends rescinding two amendments in South County

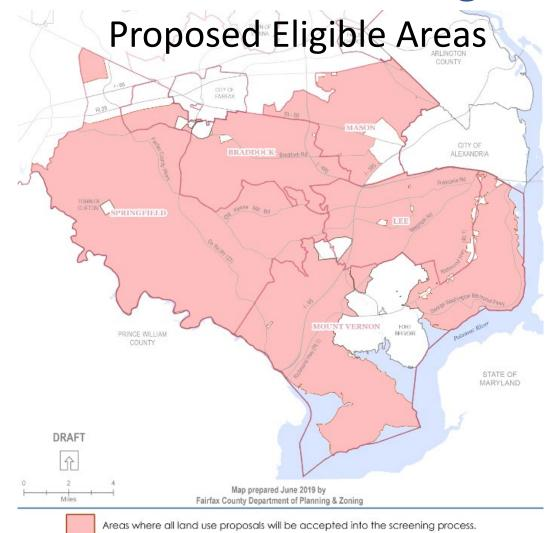
Comprehensive Plan Amendments		.7 2018				2019				
PA Name and Board Authorization Date	4	1	2	2 3	4	1	2	3	4	1
Dulles Suburban Center - Jackson Property (7/9/2013)			•—					-		
Lincolnia Planning District - Phase III (7/9/2013)			•—				-			
Topgolf Site, Kingstowne Area (10/20/2015										,
Green Building - Energy Policy Plan Update (6/20/2017)●							-			
8800 Richmond Highway (3/6/2018)	deferre	d indef	initely	(10/25/18)						
McLean CBC Study (4/10/2018)		(-							
Merrifield SC - Inova / Exxon-Mobil & Fairview Park (7/31/2018)				•			-			
West Falls Church Metro Station (7/31/2018)				•						-
Sully Station Shopping Center (7/31/2018)				•						-
One University (7/31/2018				•		-				
Terminal Road (7/31/2018)				•		•				
North Gateway CBC Sub-units A1-A2-A3 (9/25/2018)				•				-		
Huntington Avenue/Richmond Highway Interchange (9/25/2018)				-				-		
Hollin Hills Historic Overlay District (7/31/2018)				•						-
Oakwood Road Senior Housing (1/22/2019					-			-		
Lorton South-Rt 1 Suburban Center & Lower Potomac Planning District & Planning Sectors (7/9/2013)	TBD									
Natural Landscaping at County Facilities (11/18/2018)	TBD									
Fair Oaks Mall (2/5/2019)	TBD									
Heritage Resources (Annual, as needed)	TBD									
Beacon/Groveton and Hybla Valley/Gum Springs Metrorail/BRT Influence (3/20/2018)	TBD									
Fairfax Center Area, Core Area - Phase III (12/6/2016)	TBD									
Parks Comprehensive Plan Update (12/6/2011)	TBD									
Pohick Planning District & Planning Sectors (7/9/2013)	TBD									
Public Facilities Plan Map Amendment (7/9/2013)	TBD									
Transportation - County Transit Network Study (7/9/2013)	TBD									
Coastal Resource Management/Tidal Shoreline Erosion Control (7/9/2013)	TBD									
Public Schools Plan Map Amendment	TBD									
	PA Name and Board Authorization Date Dulles Suburban Center - Jackson Property (7/9/2013) Lincolnia Planning District - Phase III (7/9/2013) Topgolf Site, Kingstowne Area (10/20/2015) Green Building - Energy Policy Plan Update (6/20/2017) 8800 Richmond Highway (3/6/2018) McLean CBC Study (4/10/2018) McLean CBC Study (4/10/2018) Merrifield SC - Inova / Exxon-Mobil & Fairview Park (7/31/2018) Merrifield SC - Inova / Exxon-Mobil & Fairview Park (7/31/2018) West Falls Church Metro Station (7/31/2018) Sully Station Shopping Center (7/31/2018) One University (7/31/2018) One University (7/31/2018) North Gateway CBC Sub-units A1-A2-A3 (9/25/2018) Hollin Hills Historic Overlay District (7/31/2018) Hollin Hills Historic Overlay District (7/31/2018) Oakwood Road Senior Housing (1/22/2019) Lorton South-Rt 1 Suburban Center & Lower Potomac Planning District & Planning Sectors (7/9/2013) Natural Landscaping at County Facilities (11/18/2018) Fair Oaks Mall (2/5/2019) Heritage Resources (Annual, as needed) Beacon/Groveton and Hybla Valley/Gum Springs Metrorail/BRT Influence (3/20/2018) Fairfax Center Area, Core Area - Phase III (12/6/2011) Pohick Planning District & Planning Sectors (7/9/2013) Pohick Planning District & Planning Sectors (7/9/2013) Pohick Planning District & Planning Sectors (7/9/2013) Transportation - County Transit Network Study (7/9/2013)	PA Name and Board Authorization Date Dulles Suburban Center - Jackson Property (7/9/2013) Lincolnia Planning District - Phase III (7/9/2013) Topgolf Site, Kingstowne Area (10/20/2015) Green Building - Energy Policy Plan Update (6/20/2017) 8800 Richmond Highway (3/6/2018) Metrifield SC - Inova / Exxon-Mobil & Fairview Park (7/31/2018) Merrifield SC - Inova / Exxon-Mobil & Fairview Park (7/31/2018) Metrifield SC - Inova / Exxon-Mobil & Fairview Park (7/31/2018) Sully Station Shopping Center (7/31/2018) One University (7/31/2018) One University (7/31/2018) Terminal Road (7/31/2018) North Gateway CBC Sub-units A1-A2-A3 (9/25/2018) Hollin Hills Historic Overlay District (7/31/2018) Hollin Hills Historic Overlay District (7/31/2018) Oakwood Road Senior Housing (1/22/2019) Lorton South-Rt 1 Suburban Center & Lower Potomac Planning District & Planning Sectors (7/9/2013) Natural Landscaping at County Facilities (11/18/2018) Fair Oaks Mall (2/5/2019) Beacon/Groveton and Hybla Valley/Gum Springs Metrorail/BRT Influence (3/20/2018) Fairfax Center Area, Core Area - Phase III (12/6/2016) Parks Comprehensive Plan Update (12/6/2011) Pohick Planning District & Planning Sectors (7/9/2013) TBD Pohick Planning District & Planning Sectors (7/9/2013) TBD Coastal Resource Management/Tidal Shoreline Erosion Control (7/9/2013) TBD	PA Name and Board Authorization Date Dulles Suburban Center - Jackson Property (7/9/2013) Lincolnia Planning District - Phase III (7/9/2013) Topgolf Site, Kingstowne Area (10/20/2015) Green Building - Energy Policy Plan Update (6/20/2017) 8800 Richmond Highway (3/6/2018) McLean CBC Study (4/10/2018) Merrifield SC - Inova / Exxon-Mobil & Fairview Park (7/31/2018) Merrifield SC - Inova / Exxon-Mobil & Fairview Park (7/31/2018) Mest Falls Church Metro Station (7/31/2018) Sully Station Shopping Center (7/31/2018) One University (7/31/2018) Terminal Road (7/31/2018) North Gateway CBC Sub-units A1-A2-A3 (9/25/2018) Huntington Avenue/Richmond Highway Interchange (9/25/2018) Hollin Hills Historic Overlay District (7/31/2018) Oakwood Road Senior Housing (1/22/2019) Lorton-South-Rt-1-Suburban-Center & Lower Potomac Planning District & Planning Sectors (7/9/2013) Natural Landscaping at County Facilities (11/18/2018) Fair Oaks Mall (2/5/2019) Heritage Resources (Annual, as needed) Beacon/Groveton and Hybla Valley/Gum Springs Metrorail/BRT Influence (3/20/2018) Fairfax Center Area, Core Area - Phase III (12/6/2016) Parks Comprehensive Plan Update (12/6/2011) Pohick Planning District & Planning Sectors (7/9/2013) Public Facilities Plan Map Amendment (7/9/2013) Transportation - County Transit Network Study (7/9/2013) Transportation - County Transit Network Study (7/9/2013)	PA Name and Board Authorization Date Dulles Suburban Center - Jackson Property (7/9/2013) Lincolnia Planning District - Phase III (7/9/2013) Topgolf Site, Kingstowne Area (10/20/2015) Green Building - Energy Policy Plan Update (6/20/2017) 8800 Richmond Highway (3/6/2018) McLean CBC Study (4/10/2018) Merrifield SC - Inova / Exxon-Mobil & Fairview Park (7/31/2018) Mest Falls Church Metro Station (7/31/2018) Sully Station Shopping Center (7/31/2018) One University (7/31/2018) Terminal Road (7/31/2018) North Gateway CBC Sub-units A1-A2-A3 (9/25/2018) Huntington Avenue/Richmond Highway Interchange (9/25/2018) Hollin Hills Historic Overlay District (7/31/2019) Lorton South-Rt 1 Suburban Center & Lower Potomac Planning District & Planning Sectors (7/9/2013) Natural Landscaping at County Facilities (11/18/2018) Reacon/Groveton and Hybla Valley/Gum Springs Metrorail/BRT Influence (3/20/2018) Fair Oaks Mail (2/2/2019) Beacon/Groveton and Hybla Valley/Gum Springs Metrorail/BRT Influence (3/20/2018) Fairfax Center Area, Core Area - Phase III (12/6/2016) Parks Comprehensive Plan Update (12/6/2011) RbD Parks Comprehensive Plan Update (12/6/2011) TBD Transportation - County Transit Network Study (7/9/2013) TBD Coastal Resource Management/Tidal Shoreline Erosion Control (7/9/2013)	PA Name and Board Authorization Date Dulles Suburban Center - Jackson Property (7/9/2013) Lincolnia Planning District - Phase III (7/9/2013) Topgolf Site, Kingstowne Area (10/20/2015) Green Building - Energy Policy Plan Update (6/20/2017) 8800 Richmond Highway (3/6/2018) McLean CBC Study (4/10/2018) McLean CBC Study (4/10/2018) Merrifield SC - Inova / Exxon-Mobil & Fairview Park (7/31/2018) West Falls Church Metro Station (7/31/2018) Sully Station Shopping Center (7/31/2018) One University (7/31/2018) One University (7/31/2018) One University (7/31/2018) Huntington Avenue/Richmond Highway Interchange (9/25/2018) Huntington Avenue/Richmond Highway Interchange (9/25/2018) Hollin Hills Historic Overlay District (7/31/2018) Oakwood Road Senior Housing (1/22/2019) Lorton-South-Rt 1 Suburban Center & Lower Potomac Planning District & Planning Sectors (7/9/2013) Pair Oaks Mall (2/5/2019) Heritage Resources (Annual, as needed) Heritage Resources (Annual, as needed) Beacon/Groveton and Hybla Valley/Gum Springs Metrorail/BRT Influence (3/20/2018) Fair Ac Center Area - Phase III (1/6/2016) Parks Comprehensive Plan Update (12/6/2011) Pohick Planning District & Planning Sectors (7/9/2013) TBD Pohick Planning District & Planning Sectors (7/9/2013) TBD Coastal Resource Management/Tidal Shoreline Erosion Control (7/9/2013) TBD	PA Name and Board Authorization Date Dulles Suburban Center - Jackson Property (7/9/2013) Lincolnia Planning District - Phase III (7/9/2013) Topgolf Site, Kingstowne Area (10/20/2015) Green Building - Energy Policy Plan Update (6/20/2017) 8800 Richmond Highway (3/6/2018) McLean CBC Study (4/10/2018) Merrifield SC - Inova / Exxon-Mobil & Fairview Park (7/31/2018) West Falls Church Metro Station (7/31/2018) Sully Station Shopping Center (7/31/2018) One University (7/31/2018) North Gateway CBC Sub-units A1-A2-A3 (9/25/2018) Huntington Avenue/Richmond Highway Interchange (9/25/2018) Hollin Hills Historic Overlay District (7/31/2018) Oakwood Road Senior Housing (1/22/2019) Lorton South-Rt 1 Suburban Center & Lower Potomac Planning District & Planning Sectors (7/9/2013) Ratural Landscaping at County Facilities (11/18/2018) Fair Oaks Mall (2/5/2019) Heritage Resources (Annual, as needed) Beacon/Groveton and Hybla Valley/Gum Springs Metrorail/BRT Influence (3/20/2018) Parks Comprehensive Plan Update (12/6/2011) Parks Comprehensive Plan Update (12/6/2013) TBD Transportation - County Transit Network Study (7/9/2013) TBD Transportation - County Transit Network Study (7/9/2013) TBD Coastal Resource Management/Tidal Shoreline Erosion Control (7/9/2013) TBD	PA Name and Board Authorization Date Dulles Suburban Center - Jackson Property (7/9/2013) Lincolnia Planning District - Phase III (7/9/2013) Lincolnia Planning District - Phase III (7/9/2013) Topgoff Site, Kingstowne Area (10/20/2015) Green Building - Energy Policy Plan Update (6/20/2017) 8800 Richmond Highway (3/6/2018) McLean CBc Study (4/10/2018) McLean CBc	PA Name and Board Authorization Date Dulles Suburban Center - Jackson Property (7/9/2013) Dulles Suburban Center -	PA Name and Board Authorization Date Dulles Suburban Center - Jackson Property (7/9/2013) Dulles (5/20/2015) Dulles (5/20/2017) Dulles (5/20/2018) Dulles (5/2018) Dulles (5/20/2018) Dulles (5/2	PA Name and Board Authorization Date

Proposed Revisions to the Plan Amendment Work Program



Areas where all land use proposals will be accepted into the screening process.

Lower Potomac and Pohick Planning Districts are ineligible.



Lower Potomac and Pohick Planning
Districts are eligible.

11

Staff Recommendation

A Board Action Item to be presented at the July 16, 2019 Board of Supervisor's meeting, on the following:

- Approve the proposed modifications to the Comprehensive Plan Work Program, to rescind:
 - PA 2013-IV-LP1 (Lower Potomac Planning District and Lorton South/Route 1 Suburban Center); and,
 - PA 2013-III-P1 (Pohick Planning District)
- Endorse the proposed parameters and schedule of the 2019-2020 South County Site-Specific Plan Amendment (SSPA) Process
 - Similar to North County except the elimination of the proffer legislation criterion

Timing and Next Steps

June 12, 2019 May 23, 2019 July 16, 2019 **Planning Commission** June 18, 2019 **Planning Commission** Board Action Item on Recommendation on **Board Development** Land Use Process PA Work Program and **Process Committee** PA Work Program and **Review Committee** SSPA parameters SSPA parameters South County SSPA Begins

Sep 3 – Dec 3, 2019 Nomination Period Jan - Feb 2020
Nomination
Acceptance;
Task Force
formed

March – April 2020 Task Force Screening June 2020
Planning
Commission
Screening
(Public
Hearing)

July 2020
Board of
Supervisors
Action on
Revised Work
Program

August 2020 Detailed Review Begins

Thank you!



Appendix Slides

Eligibility Map with Current Criteria and Proposed

