# PROVIDENCE DISTRICT 2021 PAVING & RESTRIPING

Virtual Public Information Meeting March 10, 2021 6.30 pm



Presenters: Chris Wells, FCDOT

Steve Welch, VDOT











### **AGENDA**

- Proposed Striping Modifications
- > Summary
- > Q&A













# Providence District Proposed Striping Modifications













#### FAIRFAX COUNTY COMPREHENSIVE PLAN

- > Seeks to improve traffic safety and provide transportation options to people around the County
- ➤ <u>Bicycle Network Plan</u>: Establishes key bike route network and suggests type of bicycle facility
- Safer/more comfortable facility type can be implemented if space allows
- > Routes can be added to connect destinations/origins to the bike network
- > Implementation Options (if no road widening needed):
  - ➤ Capital Projects (\$\$\$)
  - > Through Paving & Restriping Process (\$)



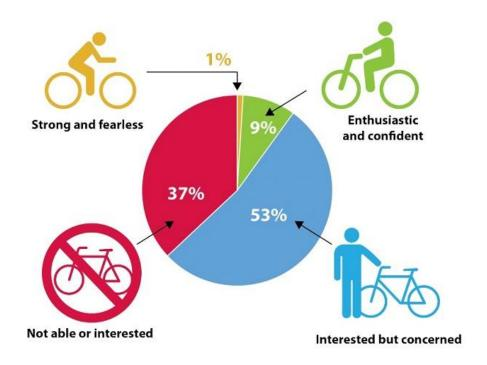








#### TYPES OF BICYCLE RIDERS IN FAIRFAX COUNTY













#### TYPES OF BICYCLE FACILITIES IN FAIRFAX COUNTY



Shared lane markings indicate a shared travel lane for bicycles and cars.



Motorists may legally cross the double yellow line in order to safely pass a person riding a bicycle, as long as the oncoming lane is clear.



#### STANDARD BIKE LANE

Bike lanes give bicycles and cars their own spaces, making it safer to pass legally.



#### **BUFFERED BIKE LANE**

Buffered bike lanes provide additional space between bicycles and cars. The extra space makes both cycling and driving more comfortable.











### BENEFITS OF BICYCLE INFRASTRUCTURE











### THE TRAFFIC CALMING EFFECT

#### Annandale Road

#### **BEFORE**



Speeding Concerns

#### **AFTER**



Top speeds virtually eliminated



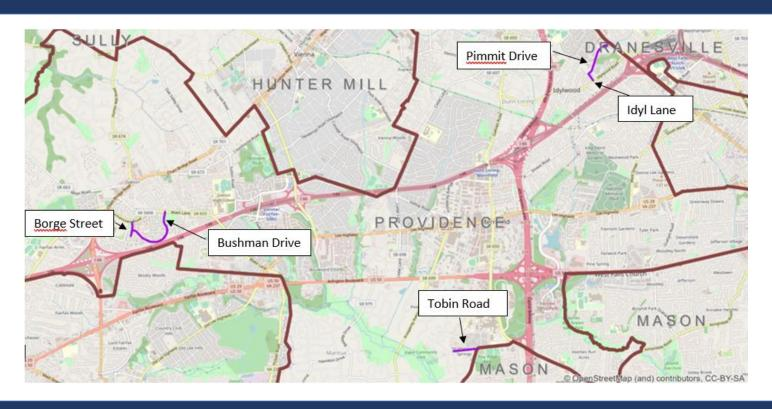








### PROVIDENCE DISTRICT RESTRIPING PROJECTS













# TOBIN ROAD - EXISTING

- ➤ Between Woodburn Road and Beverly Drive
- > Two travel lanes, on-street parking
- > Sidewalk on north side
- > No on-street bike facilities













# TOBIN ROAD - PROPOSED

- > Between Woodburn Road and Beverly Drive
- > Add bike lanes in both directions
- > On-street parking will remain on the north side
- On-street parking will be removed on the south side













### BORGE STREET - EXISTING

- > From Jermantown Road to the end of the street
- > Two travel lanes (wide)
- > Sidewalks on both sides
- > No bike facilities
- > On-street parking on both sides in some sections













### BORGE STREET - PROPOSED

- > From Jermantown Road to the end of the street
- > Add parking lanes, bike lanes, and centerline
- ➤ Improve access to the upcoming 66 Parallel Trail
- Maintain legal on-street parking on both sides of the road













### BUSHMAN DRIVE - EXISTING

- > From Blake Lane to Borge Street
- > Two travel lanes
- Sidewalks on both sides except near Blake Lane
  Park
- > No bike facilities
- > On-street parking on both sides in most sections













### BUSHMAN DRIVE - PROPOSED

- > From Blake Lane to Borge Street
- > Add eastbound bike lane
- ➤ Improve access to the upcoming 66 Parallel Trail near the tennis courts
- Maintain legal on-street parking on both sides of the road







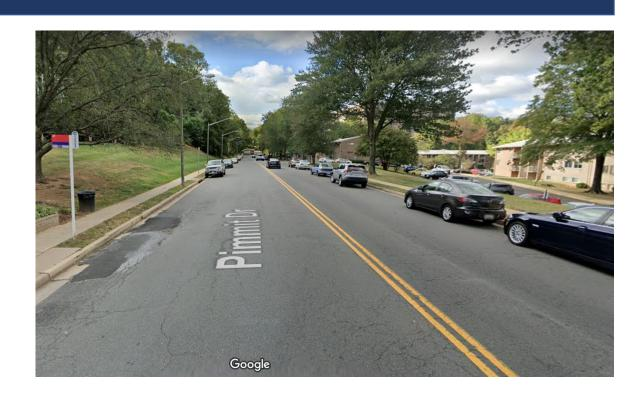






# PIMMIT DRIVE - EXISTING

- > From Leesburg Pike to Idyl Lane
- > Two travel lanes
- > Sidewalks on both sides
- > No bike facilities
- > On-street parking on both sides













### PIMMIT DRIVE - PROPOSED

- > From Leesburg Pike to Idyl Lane
- ➤ Add bike lanes where space permits
- > Maintain most legal on-street parking
- Remove on-street parking along the Idylwood Plaza frontage to improve road safety













# IDYL LANE - EXISTING

- > From Pimmit Drive to Idylwood Road
- > Two travel lanes
- > Sidewalks on both sides
- > No bike facilities
- > On-street parking on both sides













### IDYL LANE - PROPOSED

- > From Pimmit Drive to Idylwood Road
- > Add bike lanes in both directions
- ➤ Maintain existing legal on-street parking on the east side
- > Remove on-street parking on the west side













#### PEDESTRIAN SAFETY

#### Opportunity to review

- Study busy pedestrian crossing locations without crosswalk markings
- ➤ Upgrade existing crosswalk striping
- Evaluate for signage and other safety improvements













#### COMMUNITY FEEDBACK

➤ **Paving-related comments** (e.g., drainage issues, missing signage, signal repair, walkway repair and sight distance issues due to vegetation overgrowth) should be submitted through the myVDOT portal: <a href="https://my.vdot.virginia.gov/">https://my.vdot.virginia.gov/</a>. If you would like to request road repairs, please follow the "I need a road repaired" link on the VDOT portal or call 1-800-FOR-ROAD (1-800-367-7623).

Unfortunately, no additional roads can be added to the preliminary 2021 paving schedule at this point.

> Striping-related comments (e.g., marked parking lanes, crosswalks, and/or sight distance issues due to parked vehicles) can be submitted <u>electronically</u> to FCDOT.

Comments due by March 25, 2021











#### QUESTIONS/COMMENTS

#### Website:

https://www.fairfaxcounty.gov/transportation/2021-paving-and-restriping/providence/feedback

- Email: <u>ActiveFairfax@fairfaxcounty.gov</u>
- Send comments/questions by mail to: Fairfax
  County Department of Transportation, Active
  Transportation Program, 4050 Legato Road,
  Fairfax, VA 22033.

#### To ask a Question Now

# Please use the WebEx "Q&A" feature:

- Open the "Q&A" window.
- Type in your question.

#### If calling in via telephone:

 Press \*3 to "raise your hand" and to be added to the queue.









