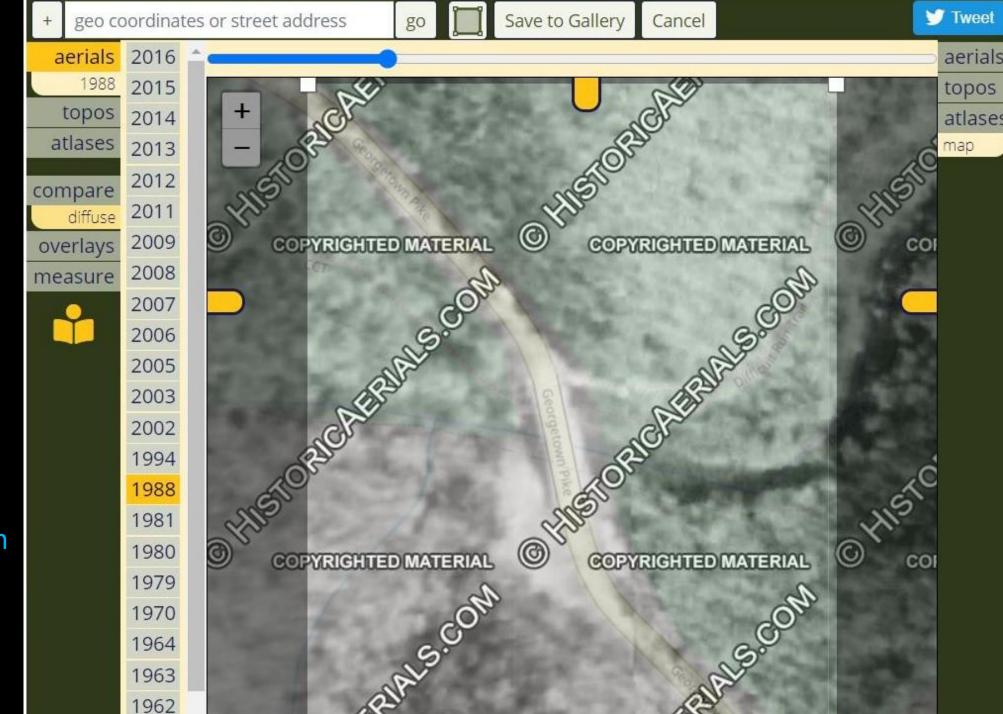


Aerial View 1988 Shows Parking Lot

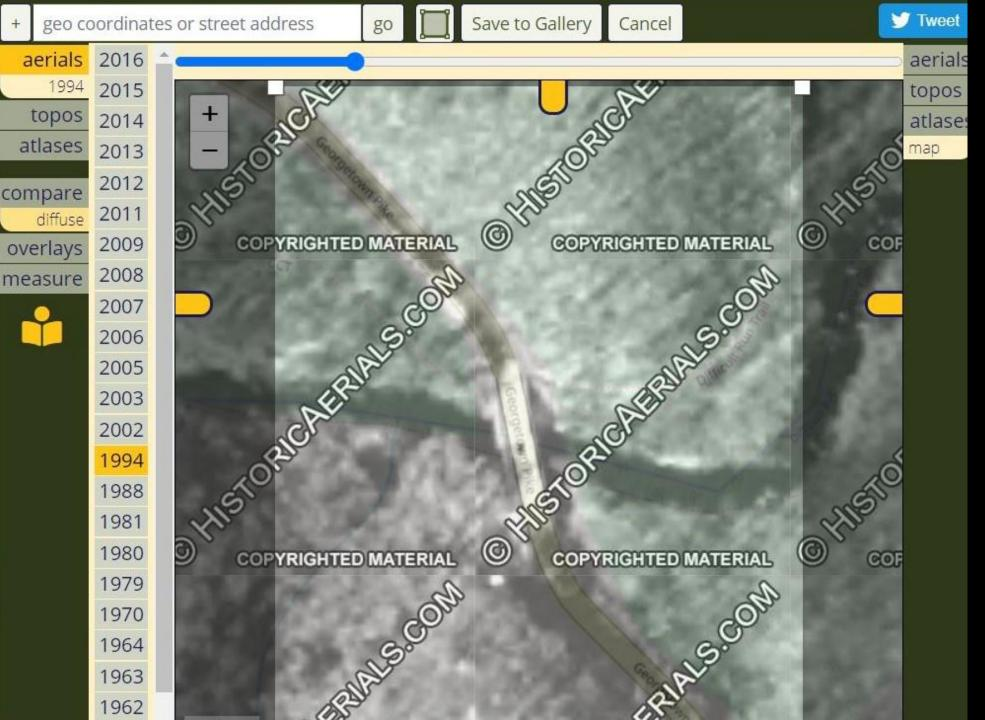
I parked here
at this time with
my kids and
hiked the parks
Trail network south
of Difficult Run



Aerial View 1994
Shows
Parking Lot
REMOVED;

Traffic had gotten
Too heavy for
VDOT to allow
Cars to enter
the road here

A guard Rail was Installed, not clearly visible



# Small parking area Is present

the bridge shown here was replaced In the 1970s



**Small parking** area is present



Note: previous bridge Replaced by Current bridge, to Lessen the blind curve aerials

topos

atlases

diffuse

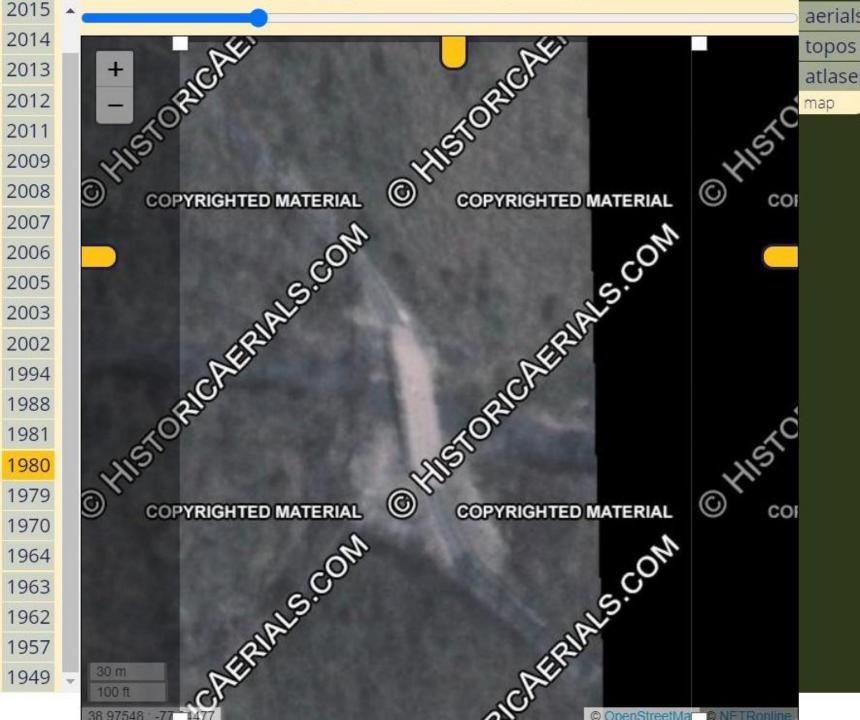
compare

overlays

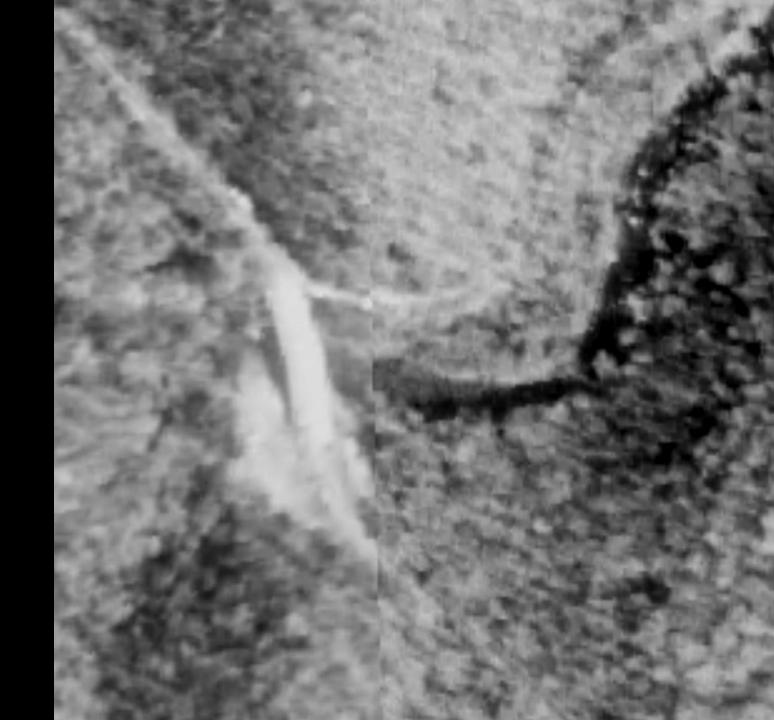
measure

Parking lot is rebuilt, where former road was

(Lot is much larger, likely in response to increased demand)



Copyrighted image Purchased from historicAerials.com



Copyrighted image Purchased from historicAerials.com

